

# **CRIMECAST® PREMIUM PLUS REPORT**

CRIMECAST<sup>®</sup> Reports indicate the likelihood of crime and loss occurring at any address in the United States, Canada, Mexico, and the United Kingdom. Each report includes CAP Scores designating the risk of crime as well as detailed maps depicting those risks within a defined radius around each location. GENERATED FOR: CAP INDEX, INC.

SITE NAME: MEXICO SAMPLE PREMIUM PLUS REPORT FOR NATIONAL PALACE

ADDRESS: PLAZA DE LA CONSTITUCIÓN S/N CENTRO 06060 CIUDAD DE MÉXICO, CDMX

CREATION DATE: MARCH 06, 2024

# 2023 CAP INDEX<sup>®</sup> SCORES

<b>MAX-1:</b>	1187
<b>MAX-3</b> :	1187
<b>MAX-6:</b>	1148
MAX-12:	1196





# **REPORT COMPONENTS**

### SCORING METHODOLOGY -

This area indicates the scoring methodology being used. Reference the Appendix page for an explanation of the various methodologies.

### **CAP SCORES** •

The Mexico/US CAP Index® Score indicates the overall risk of crime at the address.

The report also includes eight specific CAP Scores pertaining to Crimes Against Persons and Crimes Against Property, along with two Supplemental Scores.

#### CRIMECAST<sup>®</sup> MAPS •

INEGI defines over 132,000 Área Geoestadística Básica (AGEB) and equivalent units in Mexico. Each AGEB Equivalent typically contains thousands of residents with similar socioeconomic characteristics.

The Site Map shows the AGEB-Equivalent Score for each "neighborhood" surrounding a given location. The Site Map helps depict the potential origin of criminal activity occurring at the location.

Every AGEB Equivalent is assigned a numeric risk score and a corresponding risk shading.

### **MAX-3 SUMMARY PAGE**

SITE NAME: MEXICO SAMPLE PREMIUM PLUS REPORT FOR NATIONAL PALACE ADDRESS: PLAZA DE LA CONSTITUCIÓN S/N CENTRO, CIUDAD DE MÉXICO, CDMX 06060



800

400

200

100

0

2023 MEXICO CRIME RISK SCORES CAP SCORE SCALE 2000 THIS SITE'S CAP INDEX\* SCORE: CRIMES AGAINST PERSONS CRIMES AGAINST PROPERTY SUPPLEMENTAL SCORES Homicide 694 Sexual Offense Burglan 1187Rape 345 1145 Vandalisr 618 Larceny 1187 🔴 Bobbery 1171 653 123 (1.5 km.) / 100.000 pc 0.6 mi, (0.9 km.) / 2 5 km.) / 100.000 pc

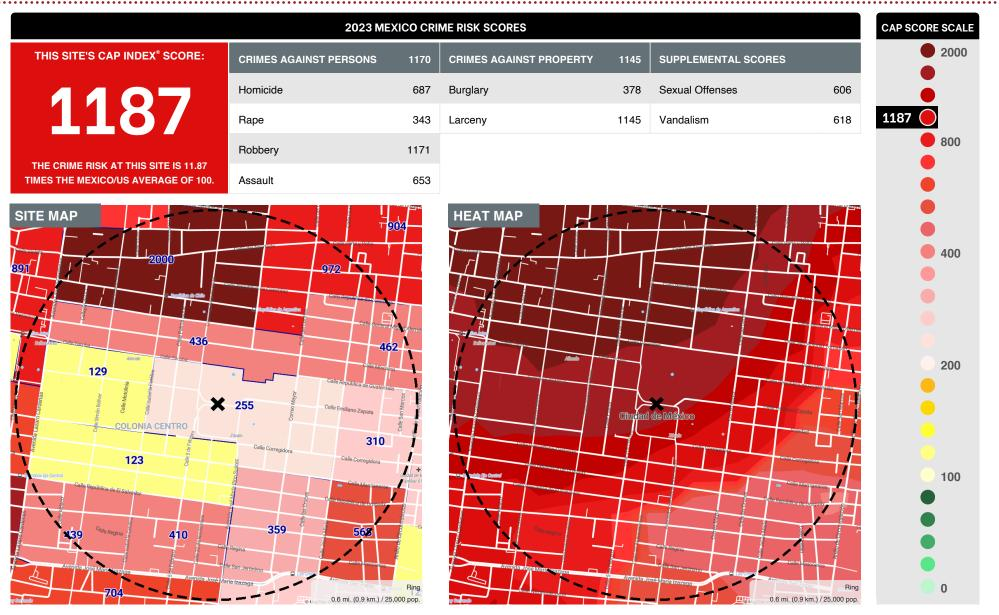
The Heat Map provides an alternative view of the risk of crime within the map window. CRIMECAST® Heat Maps are developed by calculating the CAP Index<sup>®</sup> Scores for every point on the map and then shading its corresponding risk level.

### **CAP SCORE SCALE**

CAP Scores range from 0 to 2000, with 0 representing the lowest risk and 2000 the highest: 100 is the Mexico/US average so that you can easily compare sites across the US and Mexico. A score of 600 is 6 times the Mexico/US Average, and a score of 25 indicates a risk that is 1/4 of the Mexico/US Average.









Creation Date: March 06, 2024 Database Year: 2023



CAP SCORE SCALE

1187

2000

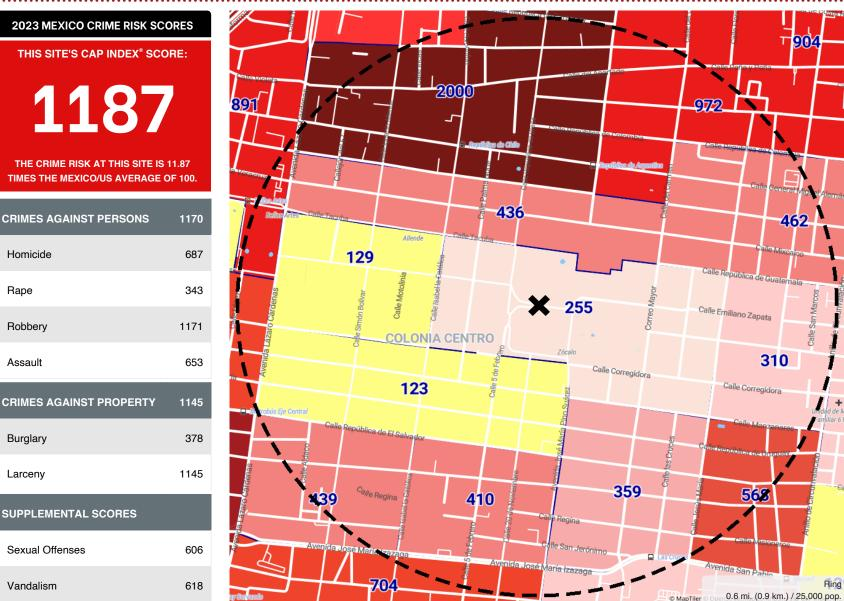
800

400

200

100

0





CRIMECAST and CAP Index are registered trademarks of CAP Index, Inc. Please note terms and conditions as presented on https://capindex.com/terms-conditions. ©2024 CAP Index, Inc. All rights reserved.

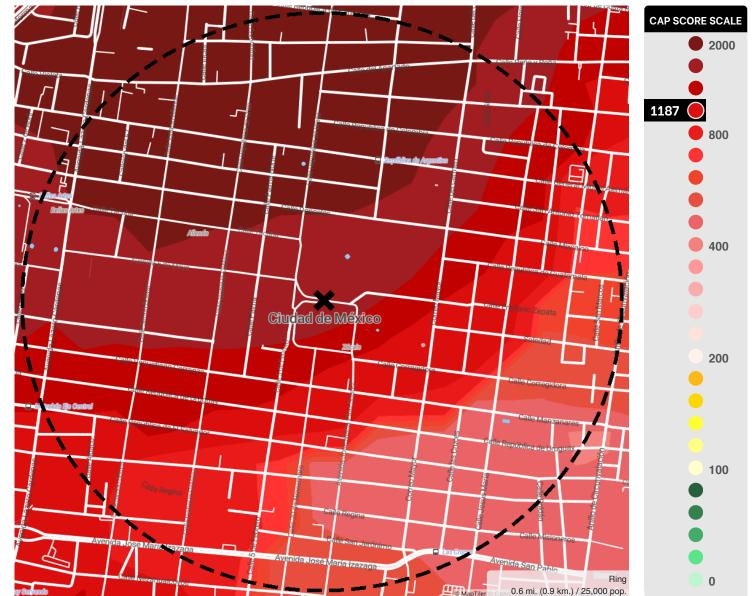
4



# 1187 THE CRIME RISK AT THIS SITE IS 11.87 TIMES THE MEXICO/US AVERAGE OF 100. **CRIMES AGAINST PERSONS** 1170 Homicide 687 Rape 343 Robbery 1171 653 Assault **CRIMES AGAINST PROPERTY** 1145 Burglary 378 Larceny 1145 SUPPLEMENTAL SCORES Sexual Offenses 606 Vandalism 618

2023 MEXICO CRIME RISK SCORES

THIS SITE'S CAP INDEX<sup>®</sup> SCORE:





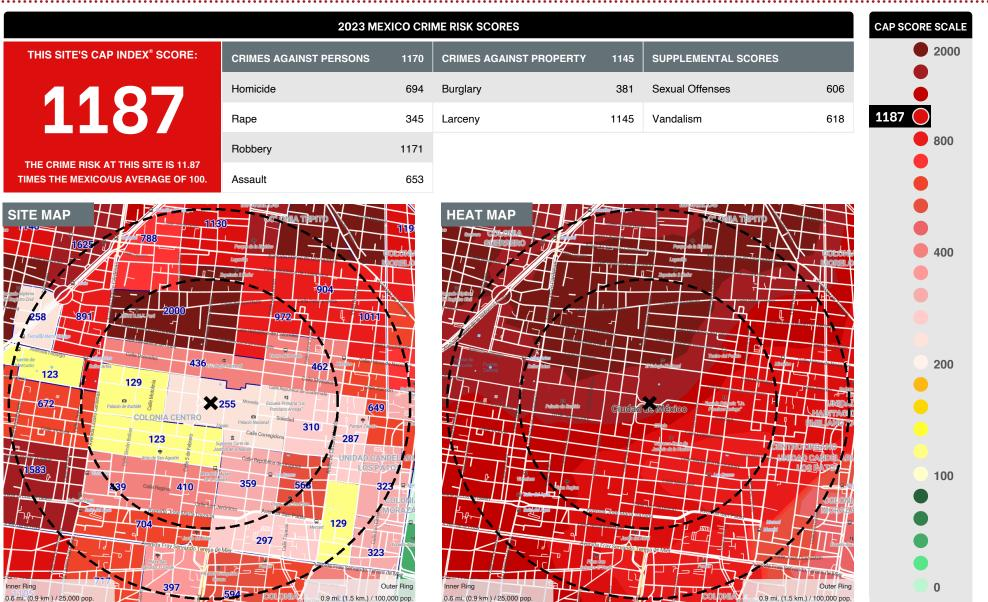


The Score Summary includes a total of 99 risk scores - 11 for each of 3 geographic levels and 3 time periods. The Mexico Scores provide the site's risk in comparison to the Mexico/US averages of 100 for each crime category, while the State Scores compare the site to the state averages and the Municipality Scores to the municipality averages. Past, Current, and Projected risk scores are provided to allow for trending.

GEOGRAPHIC LEVEL	MEXICO			CIUDAD DE MÉXICO				CUAUHTÉMOC	
CRIME RISK SCORES	<b>PAST</b> 2020	CURRENT 2023	PROJECTED 2028	PAST 2020	CURRENT 2023	PROJECTED 2028	PAST 2020	CURRENT 2023	PROJECTED 2028
CAP Index <sup>®</sup> Score	1186	1187	1180	232	231	236	114	113	115
CRIMES AGAINST PERSONS	1170	1170	1164	245	244	249	124	123	125
Homicide	687	687	675	140	140	140	131	131	130
Rape	345	343	340	118	118	118	108	108	108
Robbery	1170	1171	1164	244	243	248	119	117	119
Assault	654	653	639	189	189	190	129	128	128
CRIMES AGAINST PROPERTY	1145	1145	1141	196	195	197	92	91	92
Burglary	378	378	375	107	107	107	93	93	93
Larceny	1145	1145	1141	196	195	197	92	91	92
SUPPLEMENTAL SCORES									
Sexual Offenses	608	606	599	168	168	169	116	115	115
Vandalism	619	618	608	146	146	146	93	93	93









Creation Date: March 06, 2024 Database Year: 2023



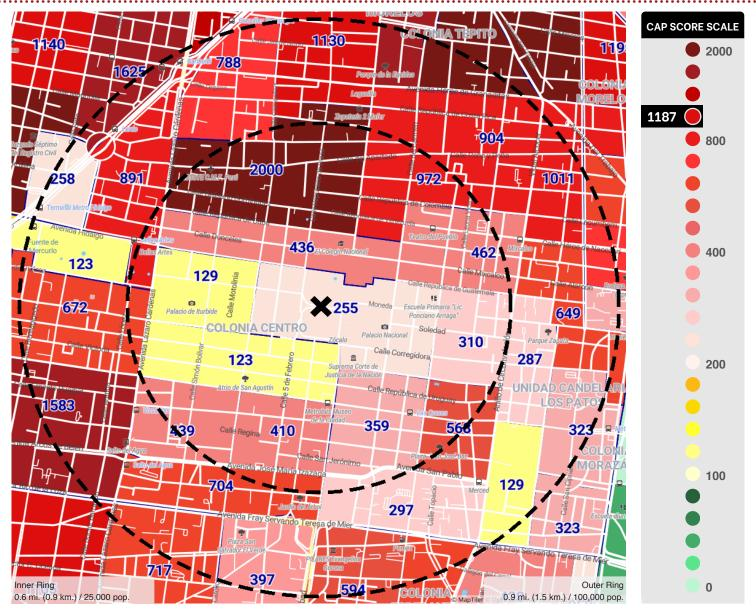
### 2023 MEXICO CRIME RISK SCORES

THIS SITE'S CAP INDEX<sup>®</sup> SCORE:



THE CRIME RISK AT THIS SITE IS 11.87 TIMES THE MEXICO/US AVERAGE OF 100.

CRIMES AGAINST PERSONS	1170
Homicide	694
Rape	345
Robbery	1171
Assault	653
CRIMES AGAINST PROPERTY	1145
Burglary	381
Larceny	1145
SUPPLEMENTAL SCORES	
Sexual Offenses	606
Vandalism	618





Creation Date: March 06, 2024 Database Year: 2023

## **MAX-3 HEAT MAP**

**SITE NAME:** MEXICO SAMPLE PREMIUM PLUS REPORT FOR NATIONAL PALACE **ADDRESS:** PLAZA DE LA CONSTITUCIÓN S/N CENTRO, CIUDAD DE MÉXICO, CDMX 06060



2023 MEXICO CRIME RISK SCORES

THIS SITE'S CAP INDEX<sup>®</sup> SCORE:



THE CRIME RISK AT THIS SITE IS 11.87 TIMES THE MEXICO/US AVERAGE OF 100.

CRIMES AGAINST PERSONS	1170
Homicide	694
Rape	345
Robbery	1171
Assault	653
CRIMES AGAINST PROPERTY	1145
Burglary	381
Larceny	1145
SUPPLEMENTAL SCORES	
Sexual Offenses	606
Vandalism	618





Creation Date: March 06, 2024 Database Year: 2023



The Score Summary includes a total of 99 risk scores - 11 for each of 3 geographic levels and 3 time periods. The Mexico Scores provide the site's risk in comparison to the Mexico/US averages of 100 for each crime category, while the State Scores compare the site to the state averages and the Municipality Scores to the municipality averages. Past, Current, and Projected risk scores are provided to allow for trending.

GEOGRAPHIC LEVEL	MEXICO			CIUDAD DE MÉXICO				CUAUHTÉMOC	
CRIME RISK SCORES	PAST 2020	CURRENT 2023	PROJECTED 2028	PAST 2020	CURRENT 2023	PROJECTED 2028	PAST 2020	CURRENT 2023	PROJECTED 2028
CAP Index <sup>®</sup> Score	1186	1187	1180	232	231	236	114	113	115
CRIMES AGAINST PERSONS	1170	1170	1164	245	244	249	124	123	125
Homicide	690	694	683	140	141	141	131	132	132
Rape	345	345	342	118	118	119	108	108	109
Robbery	1170	1171	1164	244	243	248	119	117	119
Assault	654	653	639	189	189	190	129	128	128
CRIMES AGAINST PROPERTY	1145	1145	1141	196	195	197	92	91	92
Burglary	380	381	378	107	108	108	93	93	93
Larceny	1145	1145	1141	196	195	197	92	91	92
SUPPLEMENTAL SCORES									
Sexual Offenses	608	606	599	168	168	169	116	115	115
Vandalism	619	618	608	146	146	146	93	93	93





	2023 MEX	(ICO CRI	ME RISK SCORES			CAP SCORE SCAL
THIS SITE'S CAP INDEX® SCORE:	CRIMES AGAINST PERSONS	1096	CRIMES AGAINST PROPERTY 10	094 SUPPLEMENTAL SCORES		2000
1110	Homicide	688	Burglary	411 Sexual Offenses	582	•
1148	Rape	351	Larceny 10	094 Vandalism	658	1148
THE CRIME RISK AT THIS SITE IS 11.48	Robbery	1113				<b>800</b>
TIMES THE MEXICO/US AVERAGE OF 100.	Assault	616				•
SITE MAP 20 191 320 123 113 213 357 938 275 02 192 113 213 2000 930 1405 233 140 167 7788 950 CUAUHTERDE 591 CUAUHTERDE		255 / 2 2 303	HEAT MAP			400
258 881 200 795 349 436	972 <sup>41</sup> 1011 685 908 339	36				200
171 123 129 ★55 171 552 123 123 123 123 123 123 123 123 123 123	649 336 0 310 287 0 359 568 325 0	415				
533	297 323 139	I A			THE WAY	<b>100</b>
	420 258 275 704 313	87158 239				•
1878 2000 559 359	339 727 342	8 139,			귀서	

Outer Ring

.6 mi. (2.6 km.) / 400,000 pop.

Inner Ring

0.9 mi. (1.5 km.) / 100,000 po

Creation Date: March 06, 2024 Database Year: 2023

0.9 mi. (1.5 km.) / 100,000 pc

Inner Ring

CRIMECAST and CAP Index are registered trademarks of CAP Index, Inc. Please note terms and conditions as presented on https://capindex.com/terms-conditions. ©2024 CAP Index, Inc. All rights reserved.

Outer Ring

I.6 mi. (2.6 km.) / 400,000 pop.

0

# **MAX-6 SITE MAP**

**SITE NAME:** MEXICO SAMPLE PREMIUM PLUS REPORT FOR NATIONAL PALACE **ADDRESS:** PLAZA DE LA CONSTITUCIÓN S/N CENTRO, CIUDAD DE MÉXICO, CDMX 06060



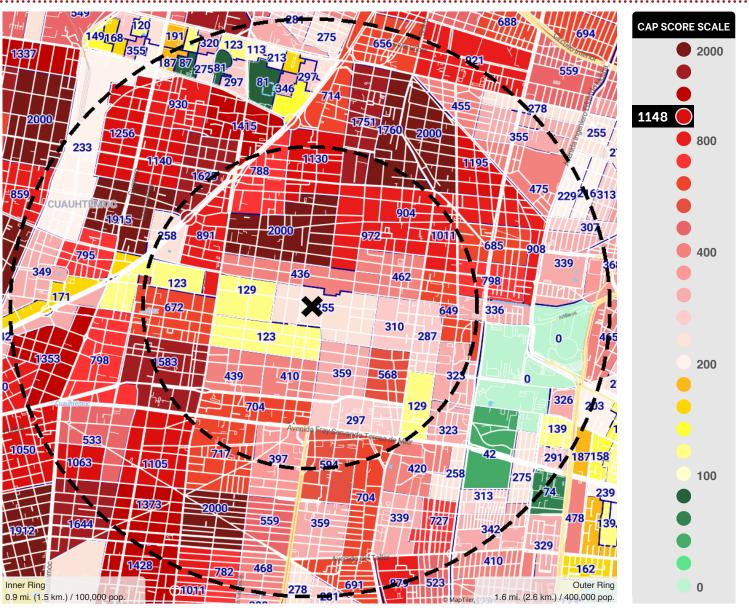
#### 2023 MEXICO CRIME RISK SCORES

THIS SITE'S CAP INDEX<sup>®</sup> SCORE:



THE CRIME RISK AT THIS SITE IS 11.48 TIMES THE MEXICO/US AVERAGE OF 100.

CRIMES AGAINST PERSONS	1096
Homicide	688
Rape	351
Robbery	1113
Assault	616
CRIMES AGAINST PROPERTY	1094
Burglary	411
Larceny	1094
SUPPLEMENTAL SCORES	
Sexual Offenses	582
Vandalism	658





Creation Date: March 06, 2024 Database Year: 2023

## **MAX-6 HEAT MAP**

**SITE NAME:** MEXICO SAMPLE PREMIUM PLUS REPORT FOR NATIONAL PALACE **ADDRESS:** PLAZA DE LA CONSTITUCIÓN S/N CENTRO, CIUDAD DE MÉXICO, CDMX 06060



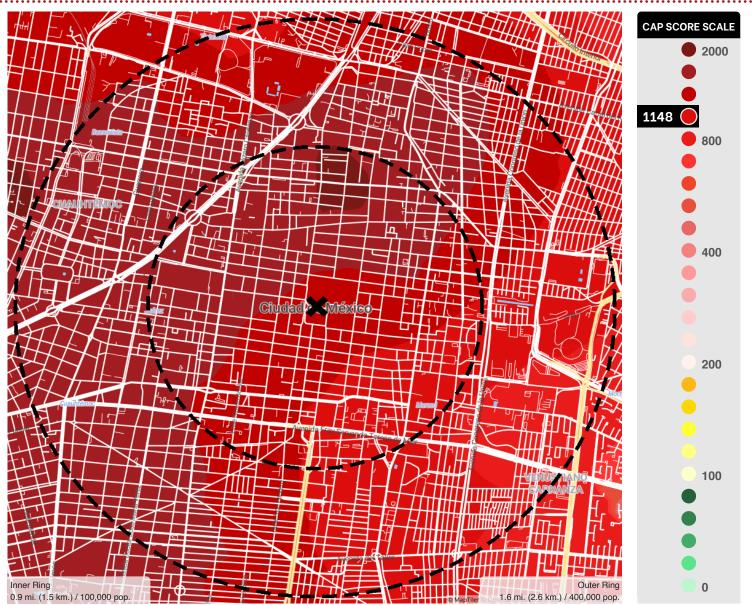
### 2023 MEXICO CRIME RISK SCORES

THIS SITE'S CAP INDEX<sup>®</sup> SCORE:



#### THE CRIME RISK AT THIS SITE IS 11.48 TIMES THE MEXICO/US AVERAGE OF 100.

CRIMES AGAINST PERSONS	1096
Homicide	688
Rape	351
Robbery	1113
Assault	616
CRIMES AGAINST PROPERTY	1094
Burglary	411
Larceny	1094
SUPPLEMENTAL SCORES	
Sexual Offenses	582
Vandalism	658







The Score Summary includes a total of 99 risk scores - 11 for each of 3 geographic levels and 3 time periods. The Mexico Scores provide the site's risk in comparison to the Mexico/US averages of 100 for each crime category, while the State Scores compare the site to the state averages and the Municipality Scores to the municipality averages. Past, Current, and Projected risk scores are provided to allow for trending.

GEOGRAPHIC LEVEL		MEXICO			CIUDAD DE MÉXICO			CUAUHTÉMOC	
CRIME RISK SCORES	<b>PAST</b> 2020	CURRENT 2023	PROJECTED 2028	PAST 2020	CURRENT 2023	PROJECTED 2028	PAST 2020	CURRENT 2023	PROJECTED 2028
CAP Index <sup>®</sup> Score	1144	1148	1134	224	224	227	110	109	110
CRIMES AGAINST PERSONS	1093	1096	1083	229	229	232	116	115	116
Homicide	688	688	678	140	140	140	131	131	131
Rape	352	351	348	121	120	121	111	110	111
Robbery	1109	1113	1100	231	231	235	113	112	113
Assault	616	616	602	178	179	179	122	121	121
CRIMES AGAINST PROPERTY	1092	1094	1084	187	186	188	88	87	87
Burglary	411	411	407	116	116	116	101	101	101
Larceny	1092	1094	1084	186	186	187	88	87	87
SUPPLEMENTAL SCORES									
Sexual Offenses	584	582	576	162	162	162	111	111	111
Vandalism	659	658	648	155	155	155	100	99	99





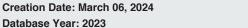
	2023 ME	XICO CRI	ME RISK SCORES				CAP SCORE SCA
THIS SITE'S CAP INDEX <sup>®</sup> SCORE:	CRIMES AGAINST PERSONS	1134	CRIMES AGAINST PROPERTY	1206	SUPPLEMENTAL SCORES		2000
1104	Homicide	667	Burglary	436	Sexual Offenses	586	ĕ
1196	Rape	349	Larceny	1207	Vandalism	752	1196 🦲
HE CRIME RISK AT THIS SITE IS 11.96	Robbery	1158					<b>800</b>
IES THE MEXICO/US AVERAGE OF 100.	Assault	617					ĕ
E MAP 34 54 54 54 54 54 54 54 55 55 5	455 401 417 407 417   559 307 455 0 475   599 307 526 501 422   504 223 627 433 423   530 504 381 366 332 530 559   70 650 504 342 730 530 559   656 501 559 485 550 485 255	123 8837 8065 333 2944 352 868 3831 20 29	HEAT MAP				400
	255 346 436 355 255 384 410 342 491	333 12		X			200
258 000 100 1000 100 1000 100 121 123 120 123 120 123   397 11 394 34 700 1000 123   423 278 433 000 123 439 410 35   300 323 500 503 1005 717 397 500   1027 300 152 133 1005 577 500 559 359   108 378 1095 677 1000 550 500	662 685 339 308 229 439   310 649 339 308 229 439   310 649 336 0 445 578   958 323 0 26 778 434 575   97 323 0 26 778 434 575   97 323 0 26 778 434 575   97 323 0 26 778 540 317   704 313 20 126 97 287 384 352   420 4123 1123 0 245 352 364 352   43 455 0 533 707 533 707 533 707	239 1 44 44 44 44 44 44 44 44 44 44 44 44 4					100

1.6 mi. (2.6 km.) / 400,000 p

Outer Ring

. (5.7 km.) / 1,600,000 pop.

Inner Ring 520 798 455 1124 1.6 mi. (2.6 km.) / 400,000 pop.



CRIMECAST and CAP Index are registered trademarks of CAP Index, Inc. Please note terms and conditions as presented on https://capindex.com/terms-conditions. ©2024 CAP Index, Inc. All rights reserved.

Outer Ring

km.) / 1,600,000 pop

0

# **MAX-12 SITE MAP**

**SITE NAME:** MEXICO SAMPLE PREMIUM PLUS REPORT FOR NATIONAL PALACE **ADDRESS:** PLAZA DE LA CONSTITUCIÓN S/N CENTRO, CIUDAD DE MÉXICO, CDMX 06060



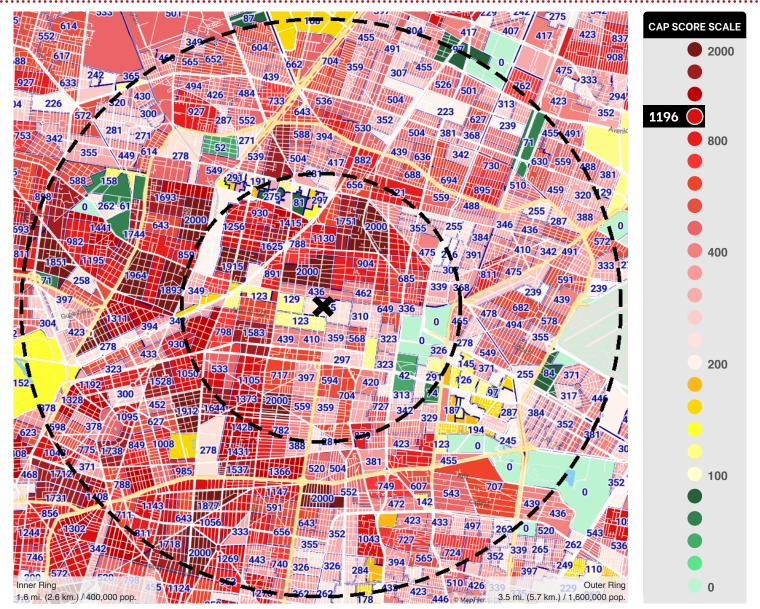
#### 2023 MEXICO CRIME RISK SCORES

THIS SITE'S CAP INDEX<sup>®</sup> SCORE:



THE CRIME RISK AT THIS SITE IS 11.96 TIMES THE MEXICO/US AVERAGE OF 100.

CRIMES AGAINST PERSONS	1134
Homicide	667
Rape	349
Robbery	1158
Assault	617
CRIMES AGAINST PROPERTY	1206
Burglary	436
Larceny	1207
SUPPLEMENTAL SCORES	
Sexual Offenses	586
Vandalism	752





## **MAX-12 HEAT MAP**

**SITE NAME:** MEXICO SAMPLE PREMIUM PLUS REPORT FOR NATIONAL PALACE **ADDRESS:** PLAZA DE LA CONSTITUCIÓN S/N CENTRO, CIUDAD DE MÉXICO, CDMX 06060



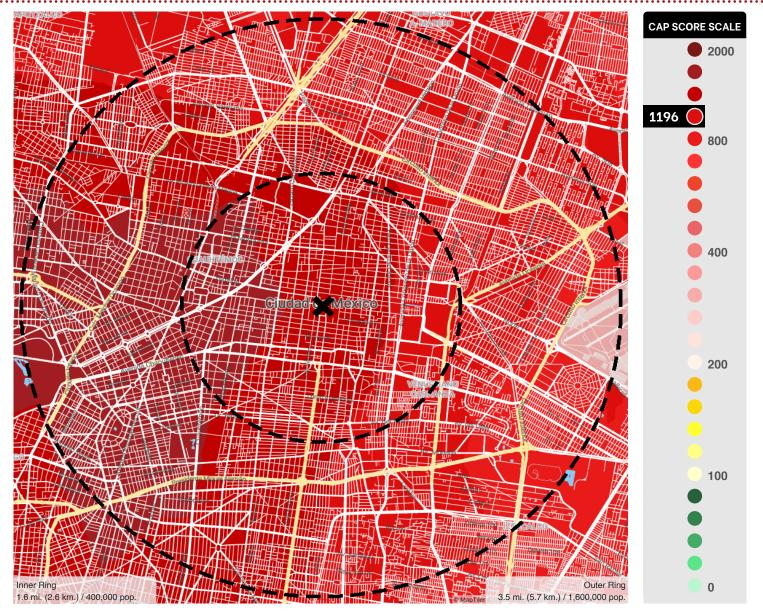
#### 2023 MEXICO CRIME RISK SCORES

THIS SITE'S CAP INDEX<sup>®</sup> SCORE:



#### THE CRIME RISK AT THIS SITE IS 11.96 TIMES THE MEXICO/US AVERAGE OF 100.

CRIMES AGAINST PERSONS	1134
Homicide	667
Rape	349
Robbery	1158
Assault	617
CRIMES AGAINST PROPERTY	1206
Burglary	436
Larceny	1207
SUPPLEMENTAL SCORES	
Sexual Offenses	586
Vandalism	752







The Score Summary includes a total of 99 risk scores - 11 for each of 3 geographic levels and 3 time periods. The Mexico Scores provide the site's risk in comparison to the Mexico/US averages of 100 for each crime category, while the State Scores compare the site to the state averages and the Municipality Scores to the municipality averages. Past, Current, and Projected risk scores are provided to allow for trending.

GEOGRAPHIC LEVEL	MEXICO		CIUDAD DE MÉXICO			CUAUHTÉMOC			
CRIME RISK SCORES	PAST 2020	CURRENT 2023	PROJECTED 2028	PAST 2020	CURRENT 2023	PROJECTED 2028	PAST 2020	CURRENT 2023	PROJECTED 2028
CAP Index <sup>®</sup> Score	1187	1196	1180	233	233	236	114	114	115
CRIMES AGAINST PERSONS	1127	1134	1119	236	236	240	120	119	120
Homicide	666	667	657	135	136	136	127	127	127
Rape	349	349	345	120	120	120	110	110	110
Robbery	1150	1158	1143	240	240	244	117	116	117
Assault	615	617	603	178	179	179	121	121	121
CRIMES AGAINST PROPERTY	1200	1206	1195	205	205	207	96	96	96
Burglary	436	436	433	123	123	123	107	107	107
Larceny	1200	1207	1195	205	205	207	96	96	96
SUPPLEMENTAL SCORES									
Sexual Offenses	587	586	579	162	163	163	112	111	112
Vandalism	752	752	747	177	177	179	114	113	114

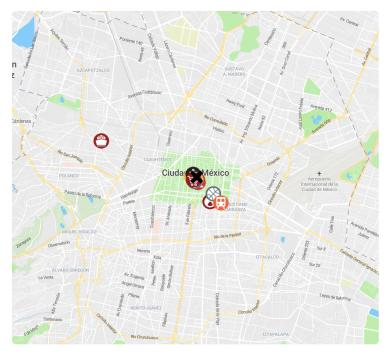


# POINT OF INTEREST (POI) DATA

SITE NAME: MEXICO SAMPLE PREMIUM PLUS REPORT FOR NATIONAL PALACE ADDRESS: PLAZA DE LA CONSTITUCIÓN S/N CENTRO, CIUDAD DE MÉXICO, CDMX 06060



This page helps to identify potential targets, threats, or other points of interest (POIs) in a site's vicinity and is based on information supplied by external data providers. This assessment focuses on select POI categories that fall within the general headings of infrastructure, transportation, and attractions.



ТҮРЕ		CLOSEST SITE	DISTAN MI.	CE IN: KM.	
Attractions					
	House Of Worship	Ciudad de México, CDMX 06000	0.1	0.2	
Ĵ	Marina	Ciudad de México, CDMX 06010	0.1	0.2	
ŧ	Shopping	Ciudad de México, CDMX 06000	0.1	0.2	
$\bigotimes$	Sports Complex	Ciudad de México, CDMX 15810	0.8	1.3	
Infras	structure				
٢	Fire Station	Ciudad de México, CDMX 15810	0.9	1.4	
	Court House	Ciudad de México, CDMX 06060	0.2	0.3	
	Hospital	Ciudad de México, CDMX 06000	0.1	0.2	
Ø	Police Station	Ciudad de México, CDMX 06060	0.1	0.2	
Transportation					
6	Bus Station	Ciudad de México, CDMX 06060	0.1	0.2	
0	Ferry Terminal	Ciudad de México, CDMX 11400	3.3	5.3	
	Train Station	Ciudad de México, CDMX 15960	1.2	1.9	

#### X indicates the current site

This information is based on data supplied by external providers. Although these sources are considered highly reliable, CAP Index, Inc. is not able to vouch for their completeness or accuracy. Nevertheless, it must be assumed that this information is in fact complete and accurate.



## **APPENDIX**



# **ABOUT CRIMECAST SCORING**

### THE CAP INDEX<sup>®</sup> SCORING SYSTEM

The CAP Index<sup>®</sup> Scoring System uses sophisticated forecasting techniques that combine demographic and business statistics with crime and loss data to calculate crime risk. The foundation of our forecasting approach is the "Social Disorganization Theory," which asserts that higher degrees of social discord in a neighborhood tend to correlate with higher levels of crime.



#### **SCORING METHODOLOGIES**

CAP Scores for a specific business application are generated using one of four CAP Index<sup>®</sup> Scoring Methodologies. These scoring methodologies account for the fact that perpetrators often travel varying distances to commit crimes (the "journey to crime") depending on the target. The scoring methodologies also consider the nature and attractiveness of different types of targets for different types of crimes. Each methodology designates a progressively larger "sphere of influence" that is used to assess the risk of crime. Each sphere is defined by a maximum geographic radius or a population threshold. These spheres have different components that drive the overall crime risk score. The inner part of the sphere focuses on the nearest neighborhoods and receives the higher percentage of the weight. The outer part of the sphere considers more distant avenues of vulnerability and receives the remaining percentage of the weight.

Scoring Methodology	Outer Ring / Population for Assessment	Weight	Inner Ring / Population for Assessment	Weight
MAX-1	1 mile (1.6 km.) <b>or</b> 25,000 people	N/A	1 mile (1.6 km.) <b>or</b> 25,000 people	100%
MAX-3	3 miles (4.8 km.) <b>or</b> 100,000 people	20%	1 mile (1.6 km.) <b>or</b> 25,000 people	80%
MAX-6	6 miles (9.7 km.) <b>or</b> 400,000 people	20%	2 miles (3.2 km.) <b>or</b> 100,000 people	80%
MAX-12	12 miles (19.3 km.) <b>or</b> 1,600,000 people	33%	4 miles (6.4 km.) <b>or</b> 400,000 people	67%

#### **CAP SCORE SCALE**

CAP Scores range from 0 to 2000, with 0 representing the lowest risk and 2000 the highest; 100 is the Mexico/US average so that you can easily compare sites across the US and Mexico. A score of 600 is 6 times the Mexico/US Average, and a score of 25 indicates a risk that is 1/4 of the Mexico/US Average.





**ABOUT CAP INDEX** 

# THE LEADERS IN CRIME RISK FORECASTING





CAP Index empowers organizations to make better-informed decisions throughout the security planning and security management cycle. Whether you are opening a new location, planning security measures for your existing locations, or conducting services off-site, our validated crime risk intelligence will help you create impactful security solutions to protect your customers, employees, assets, and your bottom line.



### **CRIMECAST° DATA & REPORTS**

Quantify and visualize your risk with our detailed, industry-leading, site-specific crime risk reports.



RISK CONSULTING & ANALYTICS Elevate your security program by having our team

of consultants produce a crime risk scoring system tailored to your organization's needs.

[		
	-	

### **TECHNOLOGY, PLATFORMS & MODULES**

Manage your security planning process and loss prevention program from one dashboard.

# HOW WE HELP: ASSESS YOUR RISK AND OUTSMART CRIME®



## 800.227.7475 | 001.610.903.3000 | capindex.com | askcap@capindex.com

